

Mapsheet - No. 049

Outside Urban Environment

Property Boundaries

Kāinga Ora Submission

### Notified PC78

#### Auckland Zoning

PC78 Zones (with infill from Operative AUP in rural, ALR, and SHA areas)

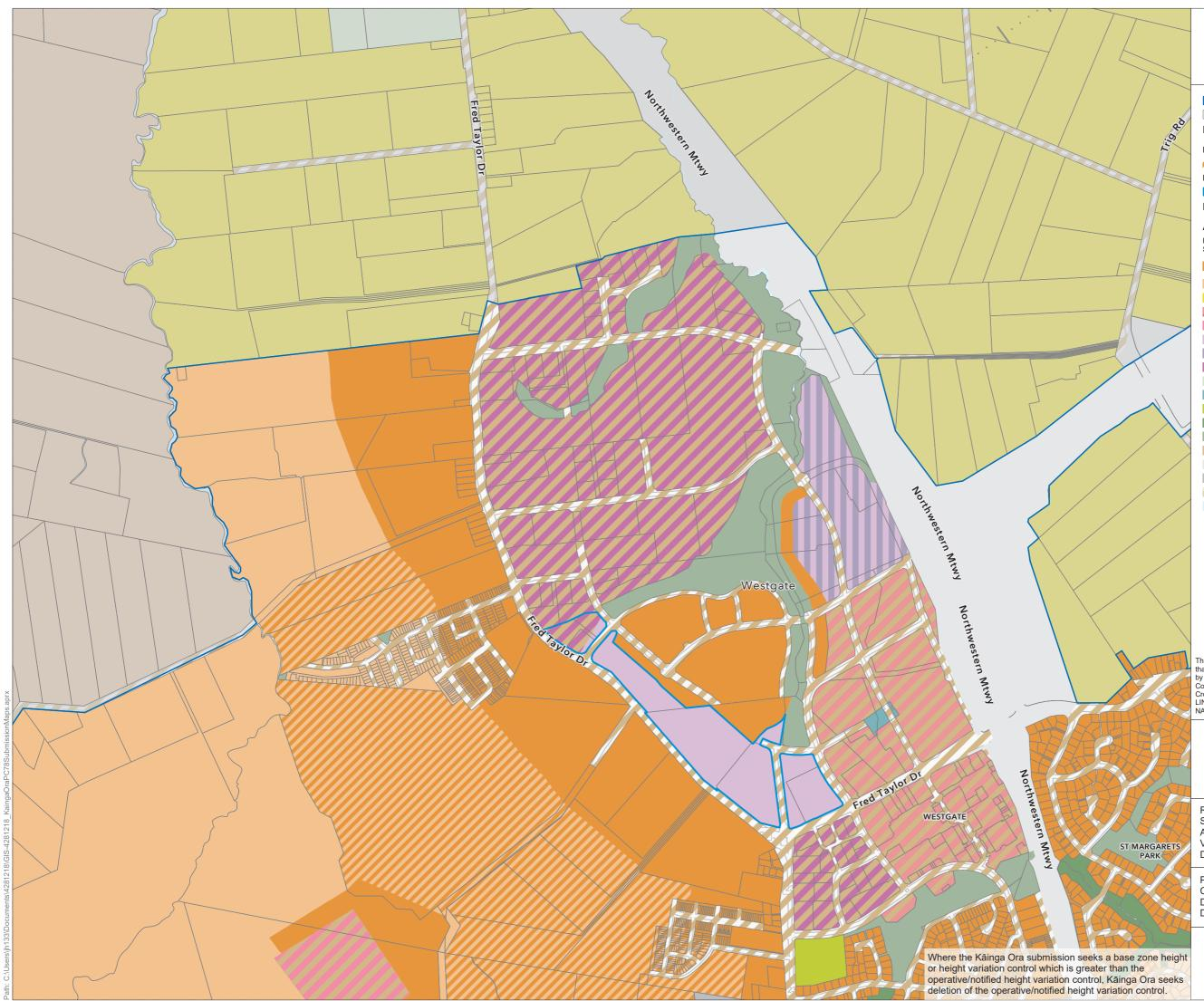
- Residential Mixed Housing Urban Zone
- Open Space Sport and Active Recreation Zone
- Open Space Conservation Zone
- Open Space Informal Recreation Zone
- Rural Rural Production Zone
- Rural Mixed Rural Zone
- Rural Countryside Living Zone
- Strategic Transport Corridor Zone
- Water [i]

This map contains data derived in part or wholly from sources other than Beca, and therefore, no representations or warranties are made by Beca as to the accuracy or completeness of this information. Contains information sourced from Auckland Council and LINZ. Crown Copyright Reserved. Esri Community Maps Contributors, LINZ, Eagle Technology, Esri, HERE, Garmin, Foursquare, METI/ NASA, USGS. Map intended for distribution as a PDF document.

0	Map Scale @ A3: 10,000
	Metres
Revision Status Author Verifier Date	1.0 Final jh133 JS 29/09/2022
Project Client Discipline Drawing No.	Kāinga Ora PC78 Submission Kāinga Ora GIS GIS-4281218-049

Г





Mapsheet – No. 050

Outside Urban Environment

Property Boundaries

### Kāinga Ora Submission

#### Kāinga Ora Proposed Zones

Terraced Housing and Apartment Buildings

Kāinga Ora Proposed Height Variation Controls

🔲 22m

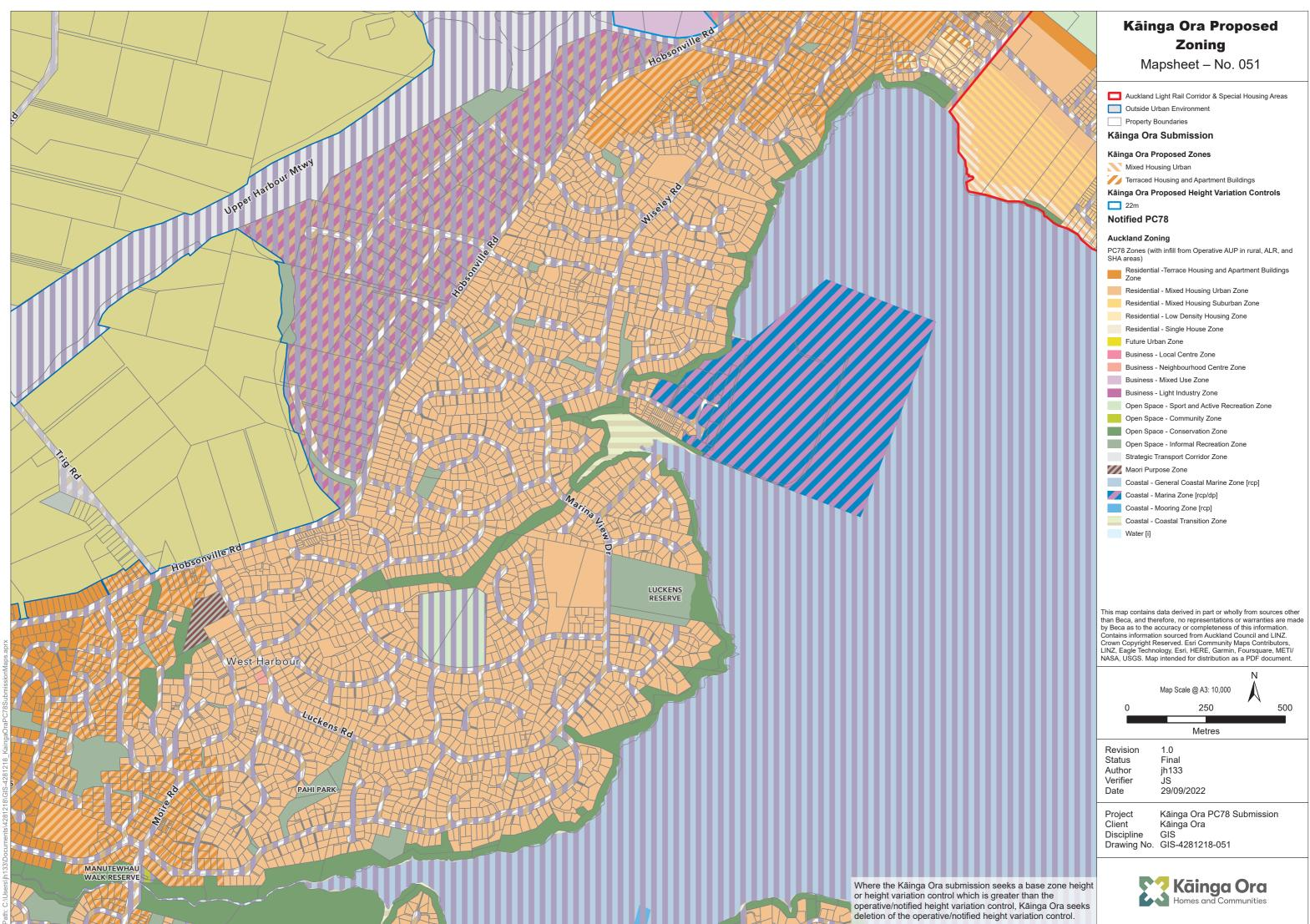
### Notified PC78

### Auckland Zoning

PC78 Zones (with infill from Operative AUP in rural, ALR, and SHA areas) Residential -Terrace Housing and Apartment Buildings Zone Residential - Mixed Housing Urban Zone Future Urban Zone Business - Metropolitan Centre Zone Business - Local Centre Zone Business - Mixed Use Zone Business - General Business Zone Business - Light Industry Zone Open Space - Sport and Active Recreation Zone Open Space - Civic Spaces Zone Open Space - Community Zone Open Space - Conservation Zone Open Space - Informal Recreation Zone Rural - Countryside Living Zone Strategic Transport Corridor Zone Special Purpose Zone Coastal - Coastal Transition Zone Water [i]

Revision 1.0 Status Final Author jh133 Verifier JS Date 29/09/2022 Project Kāinga Ora PC78 Submission Client Kāinga Ora	0	Map Scale @ A3: 10,000 250 Metres	500
Client Kāinga Ora	Status Author Verifier	Final jh133 JS	
Discipline GIS Drawing No. GIS-4281218-050	Client Discipline	Kāinga Ora GIS	







Where the Kāinga Ora submission seeks a base zone height or height variation control which is greater than the operative/notified height variation control, Kāinga Ora seeks deletion of the operative/notified height variation control.



# Kāinga Ora Proposed Zoning

## Mapsheet – No. 052

Auckland Light Rail Corridor & Special Housing Areas
Property Boundaries

### Kāinga Ora Submission

Kāinga Ora Proposed Zones

Mixed Housing Urban

### Notified PC78

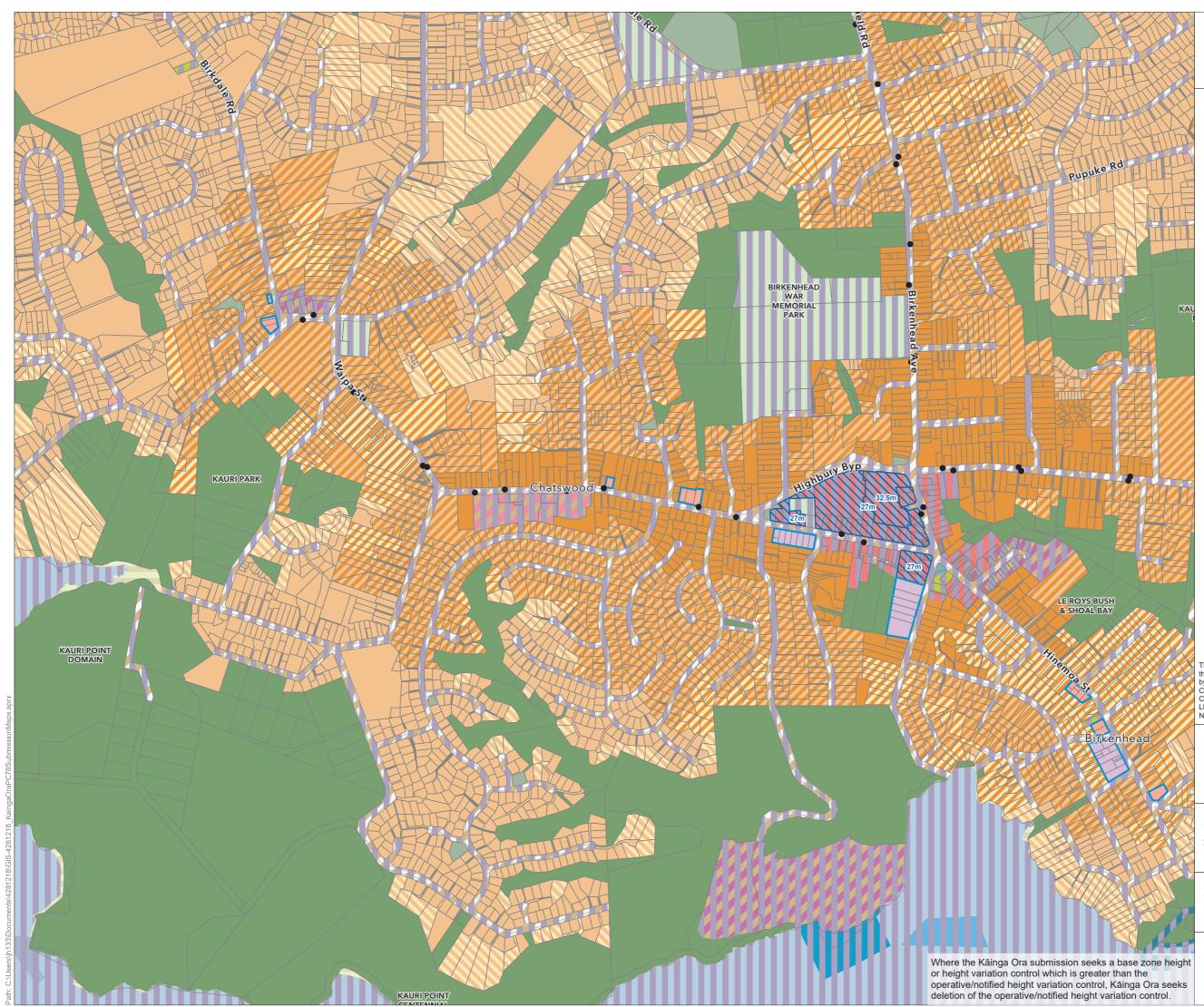
Auckland Zoning PC78 Zones (with infill from Operative AUP in rural, ALR, and SHA areas)

- Residential -Terrace Housing and Apartment Buildings Zone
- Residential Mixed Housing Urban Zone
- Residential Mixed Housing Suburban Zone
- Residential Low Density Housing Zone
- Residential Single House Zone
- Business Neighbourhood Centre Zone
- Open Space Sport and Active Recreation Zone
- Open Space Conservation Zone
- Open Space Informal Recreation Zone
- Coastal General Coastal Marine Zone [rcp]
- Coastal Mooring Zone [rcp]
- Coastal Defence Zone [rcp]
- Coastal Coastal Transition Zone

This map contains data derived in part or wholly from sources other than Beca, and therefore, no representations or warranties are made by Beca as to the accuracy or completeness of this information. Contains information sourced from Auckland Council and LINZ. Crown Copyright Reserved. Esri Community Maps Contributors, LINZ, Eagle Technology, Esri, HERE, Garmin, Foursquare, METI/ NASA, USGS. Map intended for distribution as a PDF document.

0	Map Scale @ A3: 10,000	500
Revision Status Author Verifier Date	1.0 Final jh133 JS 29/09/2022	
Project Client Discipline Drawing No.	Kāinga Ora PC78 Submissior Kāinga Ora GIS GIS-4281218-052	1

Kāinga Ora Homes and Communities



Mapsheet – No. 053

Frequent Transport Network Stops

Property Boundaries

#### Kāinga Ora Submission

#### Kāinga Ora Proposed Zones

Mixed Housing Urban

Terraced Housing and Apartment Buildings

Kāinga Ora Proposed Height Variation Controls

🔲 22m

Notified PC78

AC PC78 Height Variation Controls

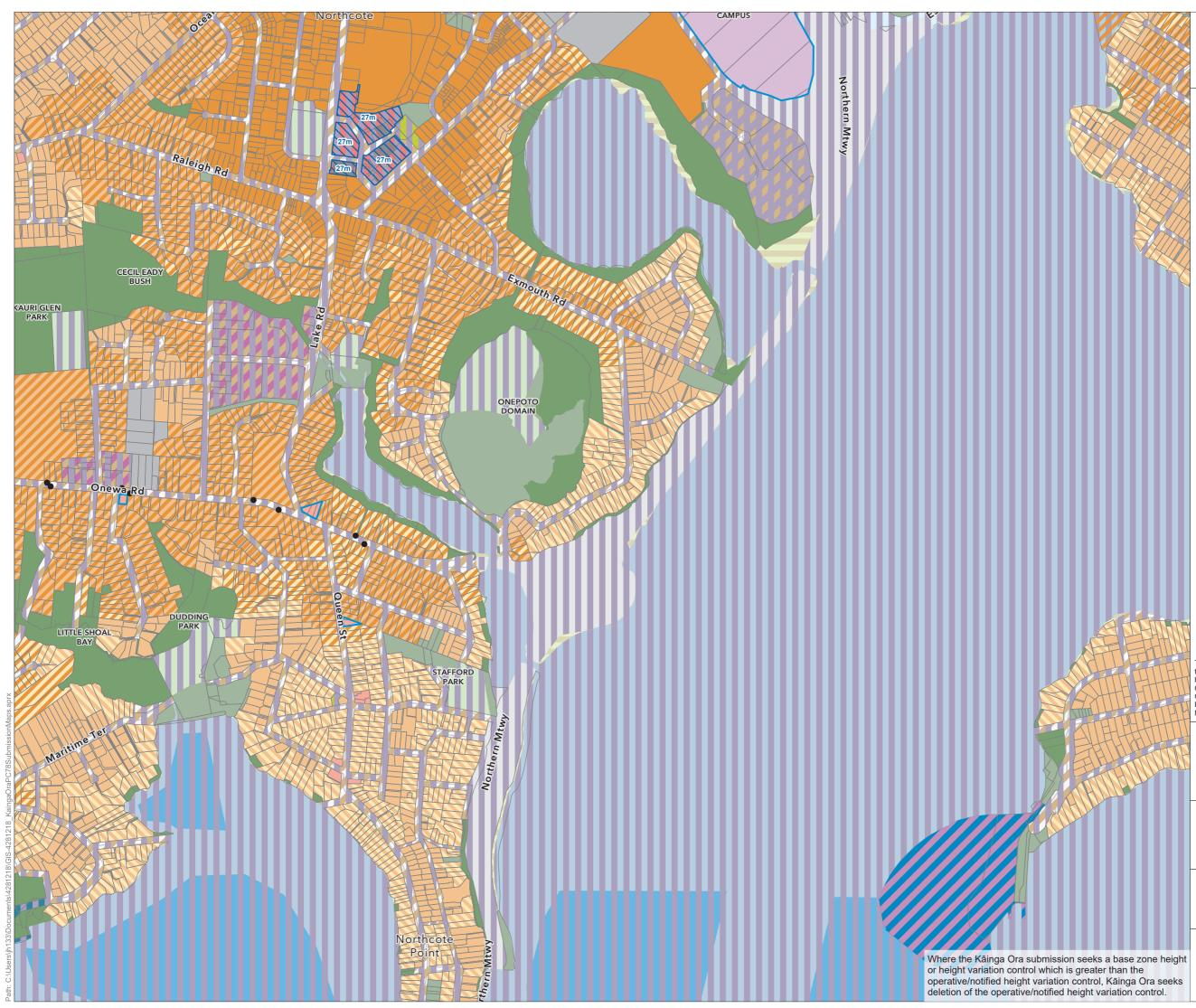
#### Auckland Zoning

PC78 Zones (with infill from Operative AUP in rural, ALR, and SHA areas) 

Residential -Terrace Housing and Apartment Buildings Zone
Residential - Mixed Housing Urban Zone
Residential - Low Density Housing Zone
Business - Town Centre Zone
Business - Local Centre Zone
Business - Neighbourhood Centre Zone
Business - Mixed Use Zone
Business - Light Industry Zone
Open Space - Sport and Active Recreation Zone
Open Space - Civic Spaces Zone
Open Space - Community Zone
Open Space - Conservation Zone
Open Space - Informal Recreation Zone
Coastal - General Coastal Marine Zone [rcp]
Coastal - Mooring Zone [rcp]
Coastal - Minor Port Zone [rcp/dp]
Coastal - Ferry Terminal Zone [rcp/dp]
Coastal - Defence Zone [rcp]
Coastal - Coastal Transition Zone
Water [i]

0	Map Scale @ A3: 10,000
	Metres
Revision Status Author Verifier Date	1.0 Final jh133 JS 29/09/2022
Project Client Discipline Drawing No.	Kāinga Ora PC78 Submission Kāinga Ora GIS GIS-4281218-053
	_





Mapsheet – No. 054

Frequent Transport Network Stops

Property Boundaries

#### Kāinga Ora Submission

#### Kāinga Ora Proposed Zones

Mixed Housing Urban

Terraced Housing and Apartment Buildings

Kāinga Ora Proposed Height Variation Controls

🔲 22m

Notified PC78

AC PC78 Height Variation Controls

#### Auckland Zoning

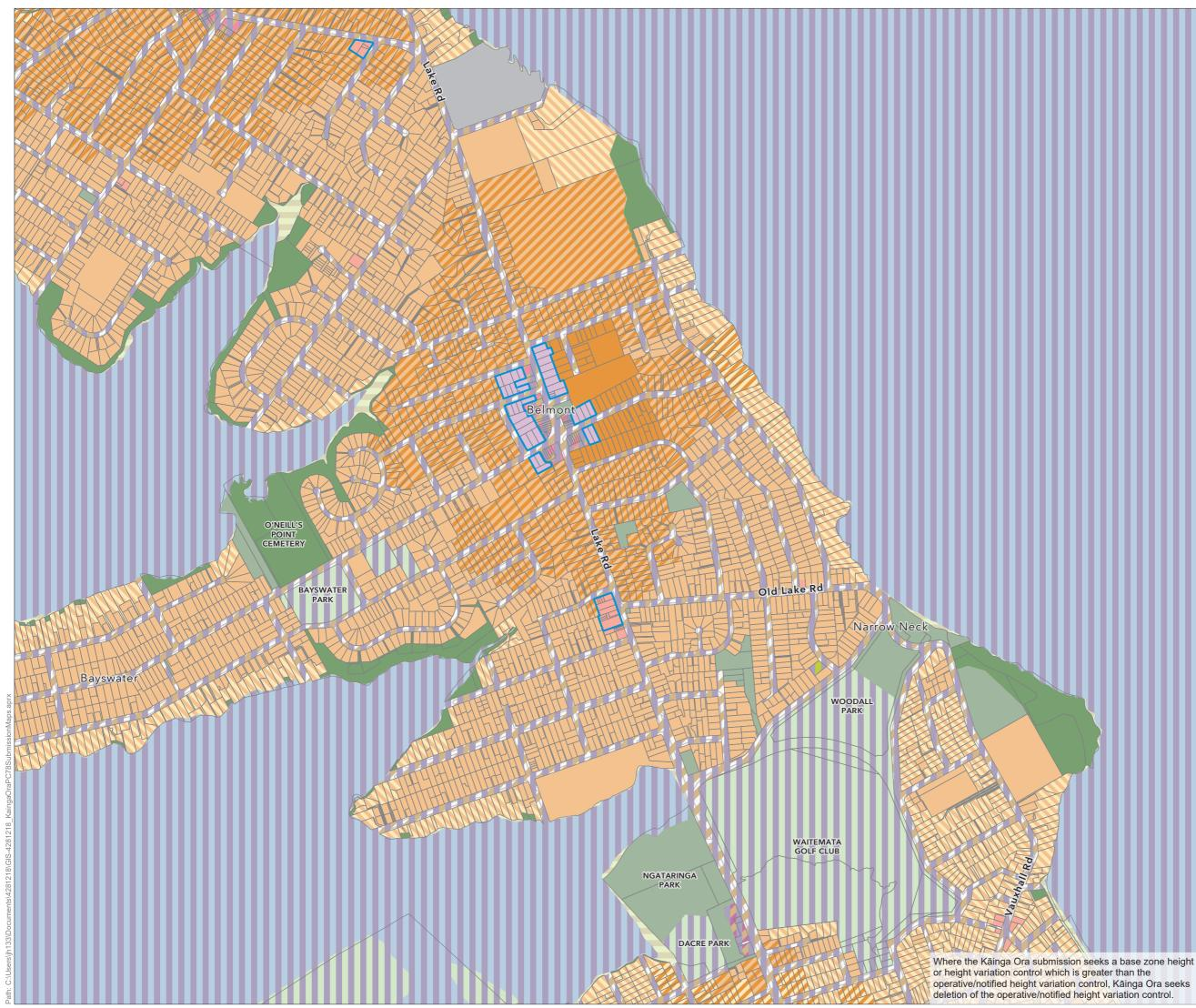
PC78 Zones (with infill from Operative AUP in rural, ALR, and SHA areas)

Residential -Terrace Housing and Apartment Buildings Zone
Residential - Mixed Housing Urban Zone
Residential - Low Density Housing Zone
Business - Town Centre Zone
Business - Neighbourhood Centre Zone
Business - Mixed Use Zone
Business - Business Park Zone
Business - Light Industry Zone
Open Space - Sport and Active Recreation Zone
Open Space - Community Zone
Open Space - Conservation Zone
Open Space - Informal Recreation Zone
Strategic Transport Corridor Zone
Special Purpose Zone
Coastal - General Coastal Marine Zone [rcp]
Coastal - Marina Zone [rcp/dp]
Coastal - Mooring Zone [rcp]
Coastal - Ferry Terminal Zone [rcp/dp]
Coastal - Coastal Transition Zone
Water [i]

This map contains data derived in part or wholly from sources other than Beca, and therefore, no representations or warranties are made by Beca as to the accuracy or completeness of this information. Contains information sourced from Auckland Council and LINZ. Crown Copyright Reserved. Esri Community Maps Contributors, LINZ, Eagle Technology, Esri, HERE, Garmin, Foursquare, METI/ NASA, USGS. Map intended for distribution as a PDF document.

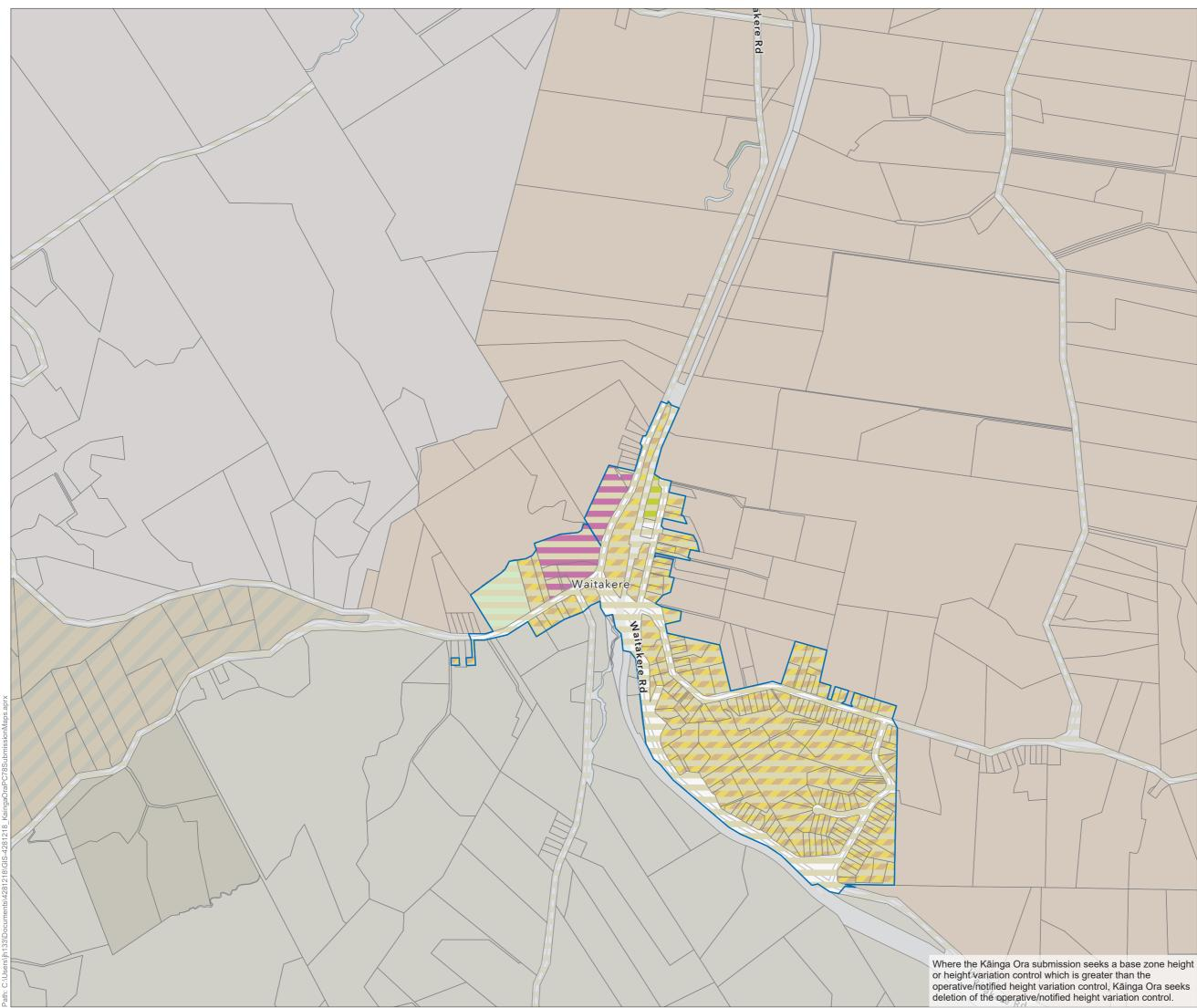
0	Map Scale @ A3: 10,000 A 250 500	
	Metres	
Revision Status Author Verifier Date	1.0 Final jh133 JS 29/09/2022	
Project Client Discipline Drawing No.	Kāinga Ora PC78 Submission Kāinga Ora GIS GIS-4281218-054	

Kāinga Ora Homes and Communities









Mapsheet - No. 056

Outside Urban Environment

Property Boundaries

Kāinga Ora Submission

### Notified PC78

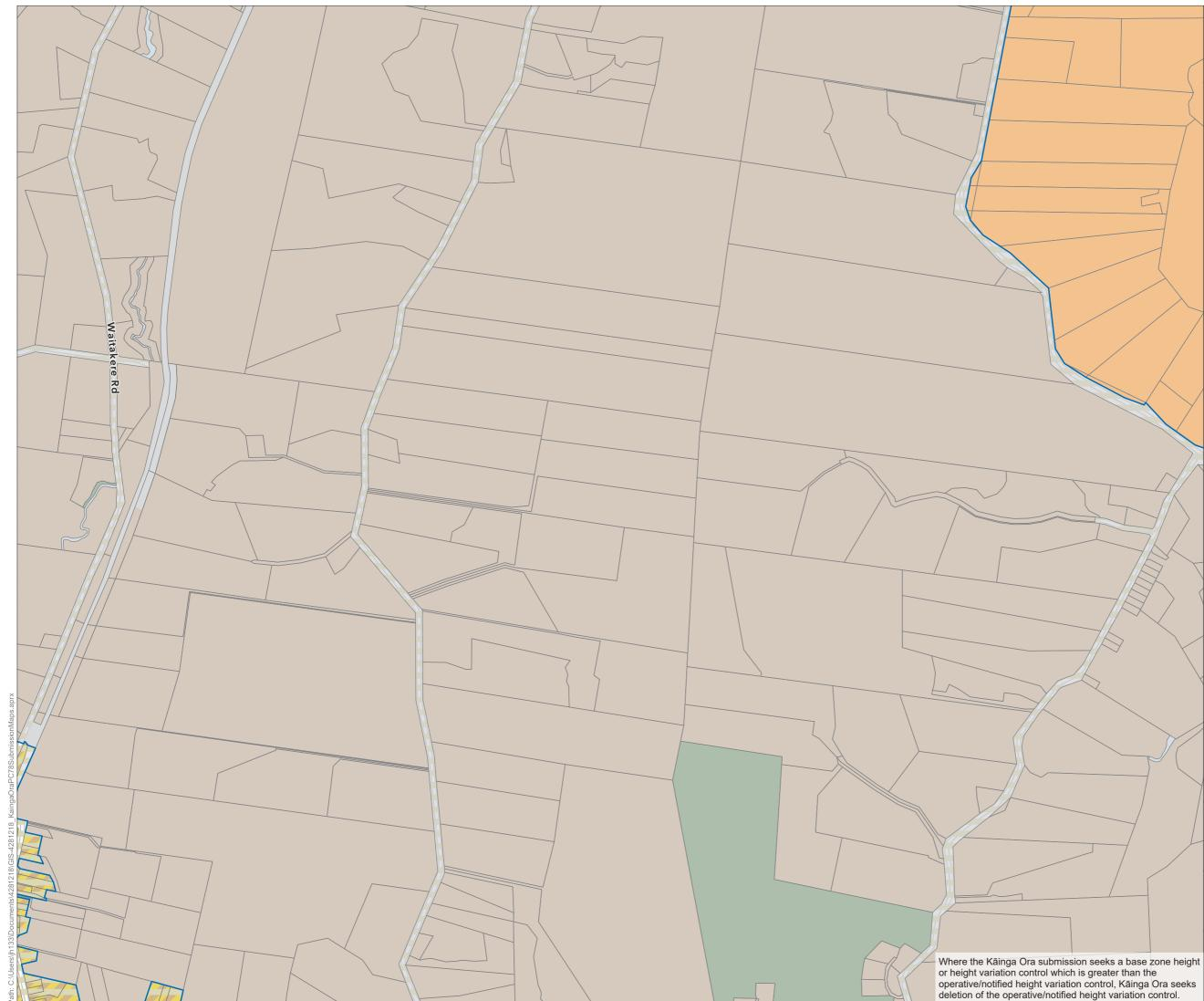
#### Auckland Zoning

 $\mathsf{PC78}$  Zones (with infill from Operative AUP in rural, ALR, and SHA areas)

Residential - Rural and Coastal Settlement Zone Business - Light Industry Zone

- Open Space Sport and Active Recreation Zone
- Open Space Community Zone
- Open Space Conservation Zone
- Rural Rural Production Zone
- Rural Rural Conservation Zone
- Rural Countryside Living Zone
- Rural Waitakere Foothills Zone
- Rural Waitakere Ranges Zone
- Strategic Transport Corridor Zone
- Water [i]

0	Map Scale @ A3: 10,000 250 500 Metres
Revision Status Author Verifier Date	1.0 Final jh133 JS 29/09/2022
Project Client Discipline Drawing No.	Kāinga Ora
Σ	Kāinga Ora Homes and Communities



Mapsheet - No. 057

Outside Urban Environment

Property Boundaries

### Kāinga Ora Submission

Kāinga Ora Proposed Zones

Mixed Housing Urban

### Notified PC78

Auckland Zoning

PC78 Zones (with infill from Operative AUP in rural, ALR, and SHA areas)

- Residential Mixed Housing Urban Zone
- Residential Single House Zone

Residential - Rural and Coastal Settlement Zone

Open Space - Community Zone

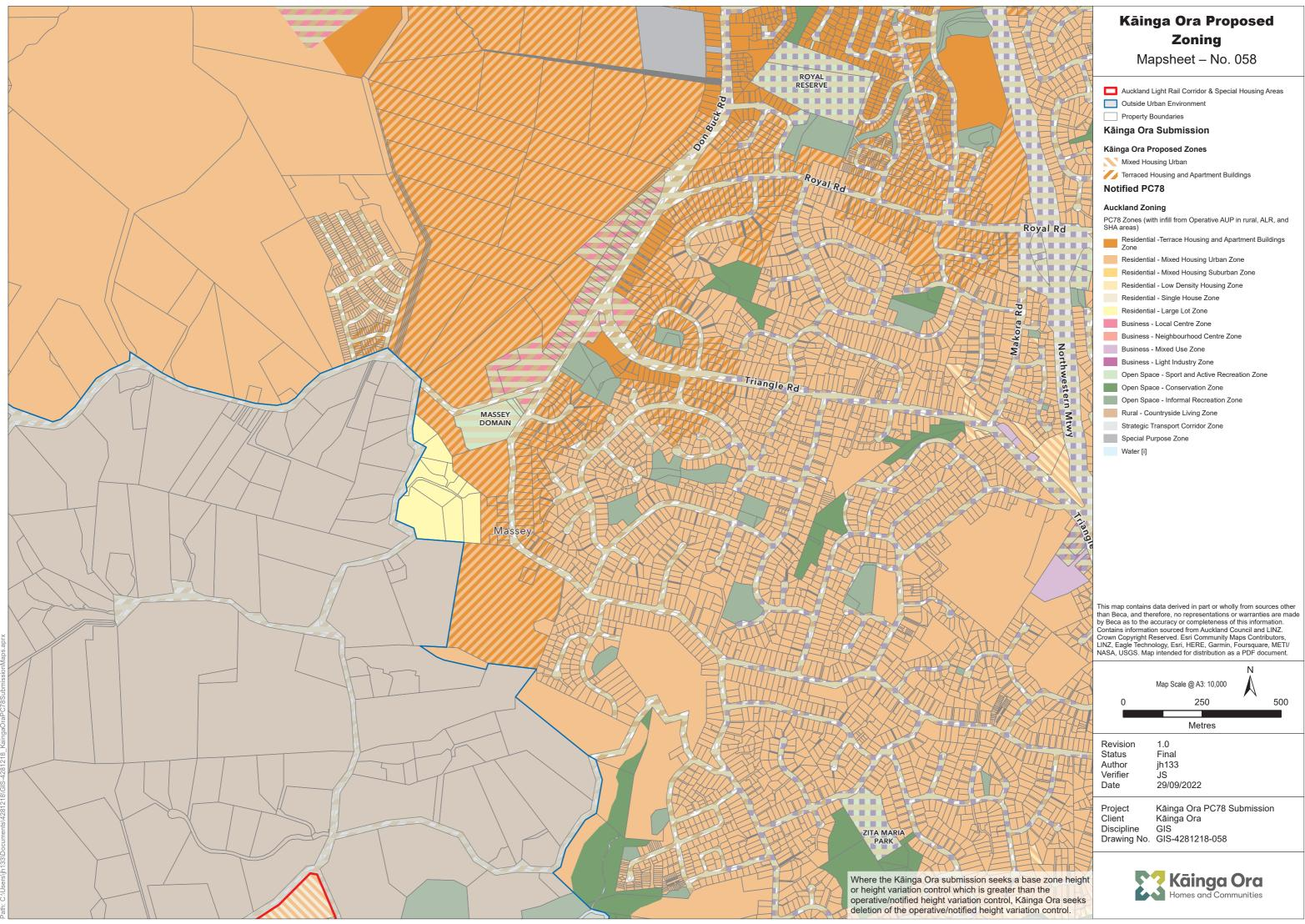
Open Space - Conservation Zone

Rural - Countryside Living Zone

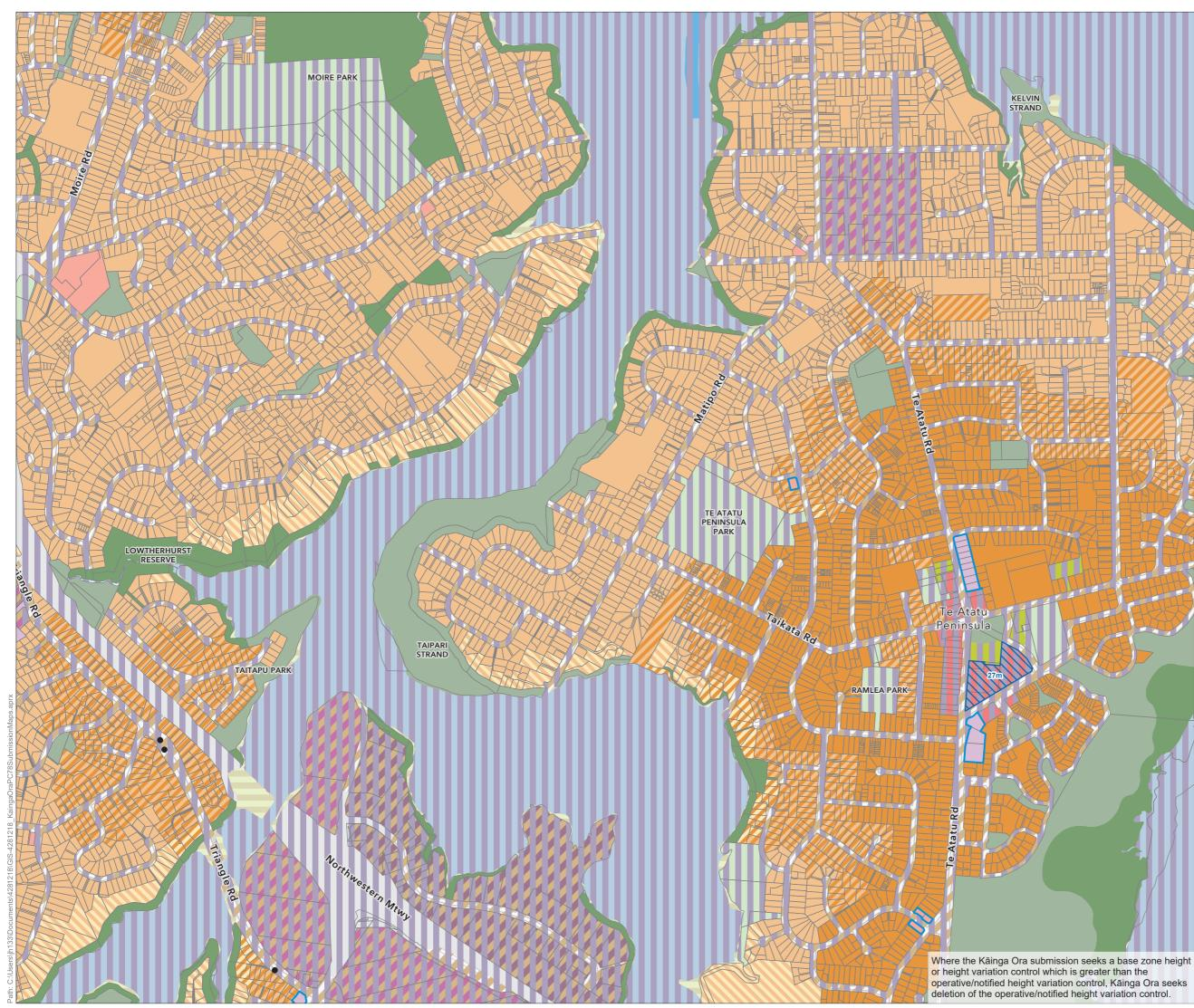
Strategic Transport Corridor Zone

Water [i]

	Map Scale @ A3: 10,000	
0	250 500	
	Metres	
Revision Status Author Verifier Date	1.0 Final jh133 JS 29/09/2022	
	Kāinga Ora PC78 Submission Kāinga Ora GIS GIS-4281218-057	
ε	Kāinga Ora Homes and Communities	



Residential -Terrace Housing and Apartment Buildings Zone
Residential - Mixed Housing Urban Zone
Residential - Mixed Housing Suburban Zone
Residential - Low Density Housing Zone
Residential - Single House Zone
Residential - Large Lot Zone
Business - Local Centre Zone
Business - Neighbourhood Centre Zone
Business - Mixed Use Zone
Business - Light Industry Zone
Open Space - Sport and Active Recreation Zone
Open Space - Conservation Zone
Open Space - Informal Recreation Zone
Rural - Countryside Living Zone
Strategic Transport Corridor Zone
Special Purpose Zone
Water [i]



Mapsheet – No. 059

Frequent Transport Network Stops

Property Boundaries

#### Kāinga Ora Submission

#### Kāinga Ora Proposed Zones

Mixed Housing Urban

Terraced Housing and Apartment Buildings

Kāinga Ora Proposed Height Variation Controls

🔲 22m

Notified PC78

AC PC78 Height Variation Controls

#### Auckland Zoning

PC78 Zones (with infill from Operative AUP in rural, ALR, and SHA areas)

Residential -Terrace Housing and Apartment Buildings Zone
Residential - Mixed Housing Urban Zone
Residential - Low Density Housing Zone
Business - Town Centre Zone
Business - Neighbourhood Centre Zone
Business - Mixed Use Zone
Business - Heavy Industry Zone
Business - Light Industry Zone
Open Space - Sport and Active Recreation Zone
Open Space - Community Zone
Open Space - Conservation Zone
Open Space - Informal Recreation Zone
Strategic Transport Corridor Zone
Coastal - General Coastal Marine Zone [rcp]
Coastal - Mooring Zone [rcp]
Coastal - Coastal Transition Zone
Water [i]

This map contains data derived in part or wholly from sources other than Beca, and therefore, no representations or warranties are made by Beca as to the accuracy or completeness of this information. Contains information sourced from Auckland Council and LINZ. Crown Copyright Reserved. Esri Community Maps Contributors, LINZ, Eagle Technology, Esri, HERE, Garmin, Foursquare, METI/ NASA, USGS. Map intended for distribution as a PDF document.

0	Map Scale @ A3: 10,000 250 500 Metres
Revision	1.0
Status	Final
Author	jh133
Verifier	JS
Date	29/09/2022
Project	Kāinga Ora PC78 Submission
Client	Kāinga Ora
Discipline	GIS
Drawing No.	GIS-4281218-059

Kāinga Ora Homes and Communities





Where the Kāinga Ora submission seeks a base zone height or height variation control which is greater than the operative/notified height variation control, Kāinga Ora seeks deletion of the operative/notified height variation control.

	Kāinga Ora Proposed Zoning Mapsheet – No. 060	
Kāi		
Kāi	nga Ora Proposed Zones	
	Terraced Housing and Apartment Buildings	
No	tified PC78	
Auc	kland Zoning	
	8 Zones (with infill from Operative AUP in rural, ALR, and areas)	
	Residential -Terrace Housing and Apartment Buildings Zone	
	Residential - Mixed Housing Urban Zone	
	Open Space - Conservation Zone	
	Open Space - Informal Recreation Zone	
	Coastal - General Coastal Marine Zone [rcp]	
	Coastal - Coastal Transition Zone	

